Forest Resources in Kennebec County



Andy Cutko Maine Department of Conservation October 2010

Topics to Be Covered:

Land Uses and Trends

Forest Types, Conditions, and Trends

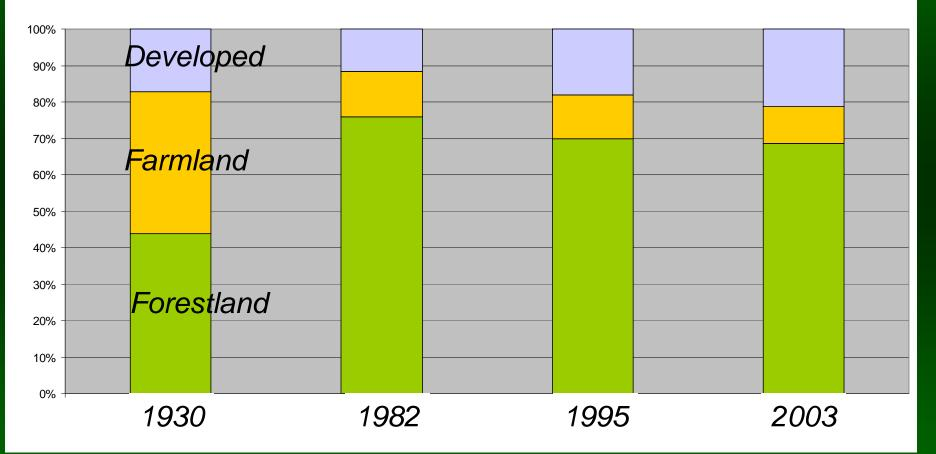
Management Considerations

Take Home Messages

Land Uses In Developed Kennebec County 21% Agriculture 10% Forestland 69%

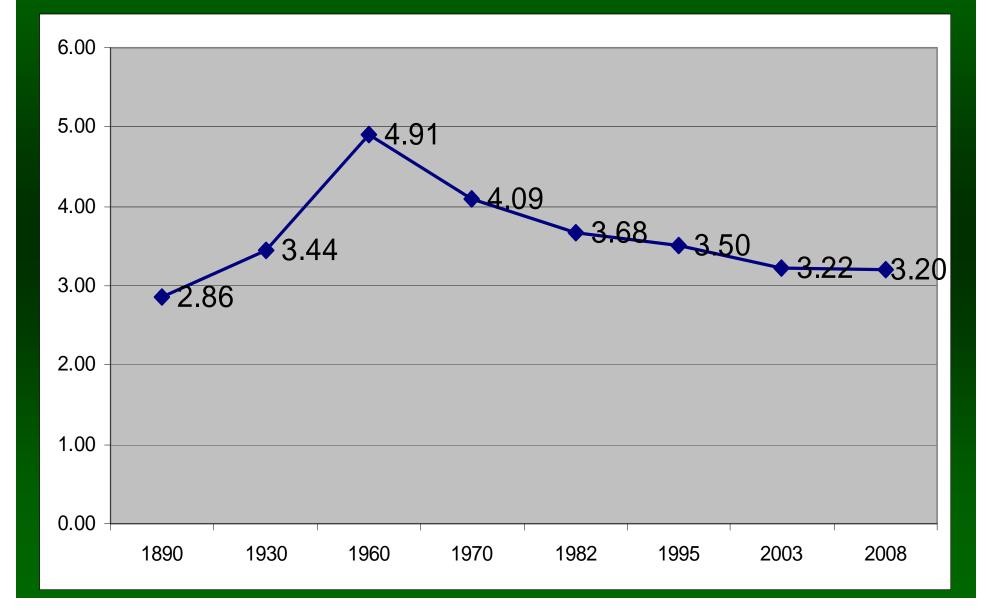


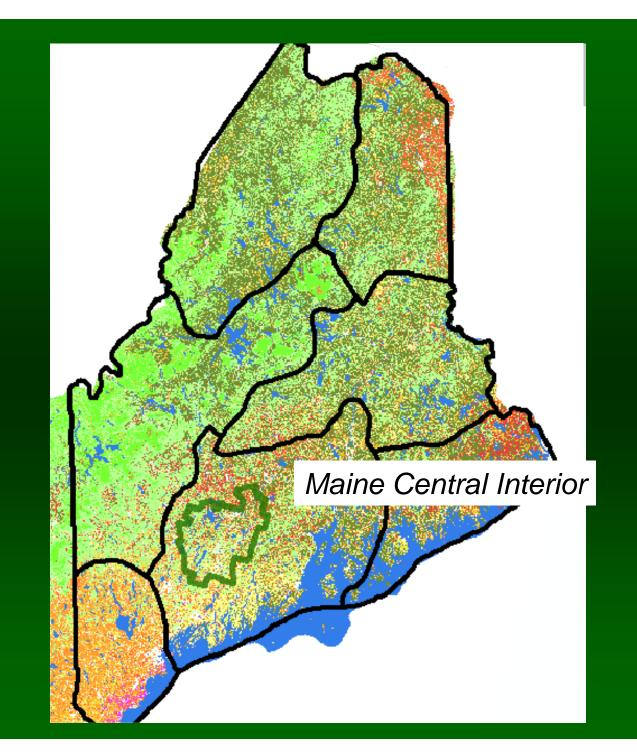
Land uses in Kennebec County



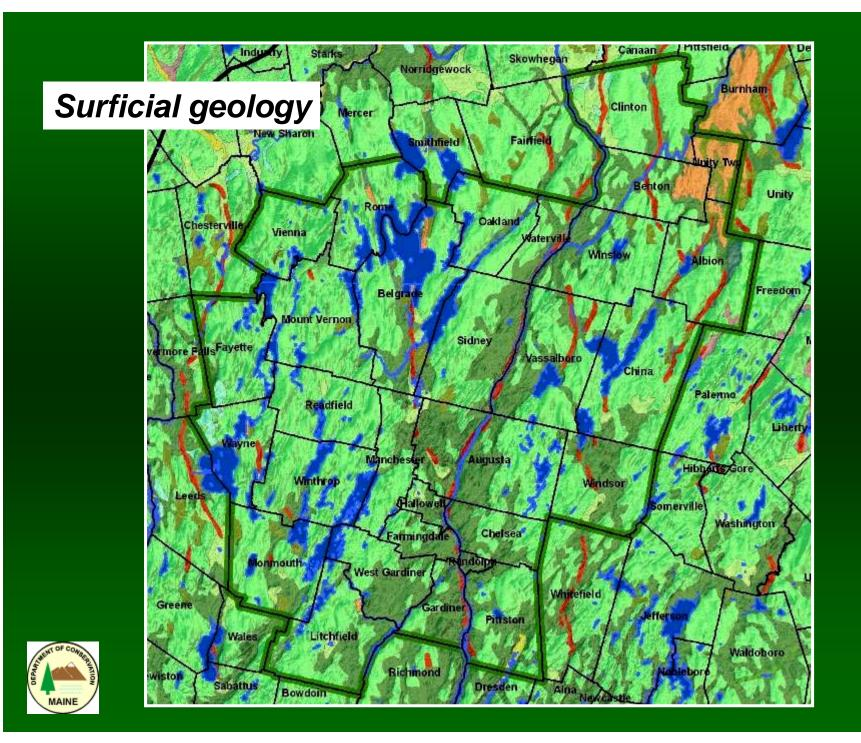


Forestland Acres per capita, Kennebec County

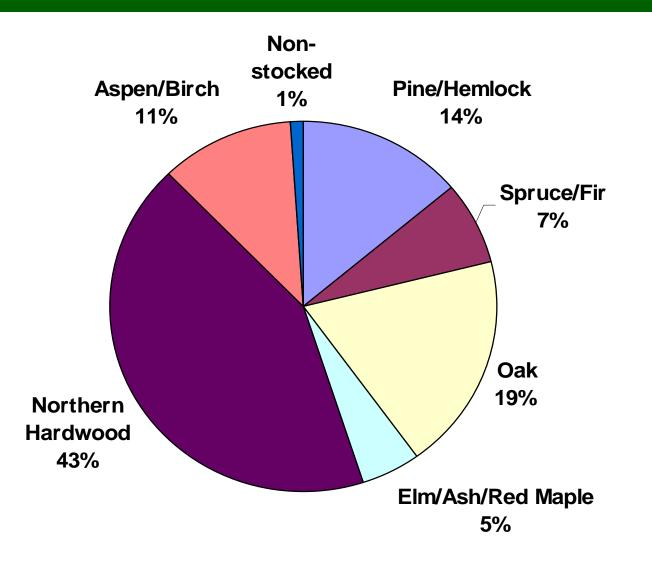






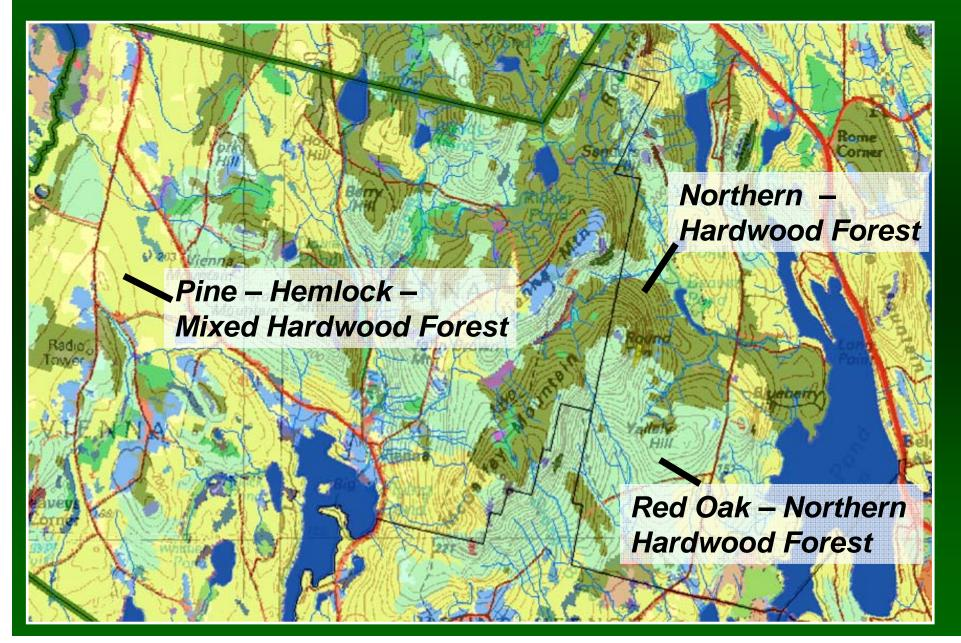


Forest Types in Kennebec County (MFS)

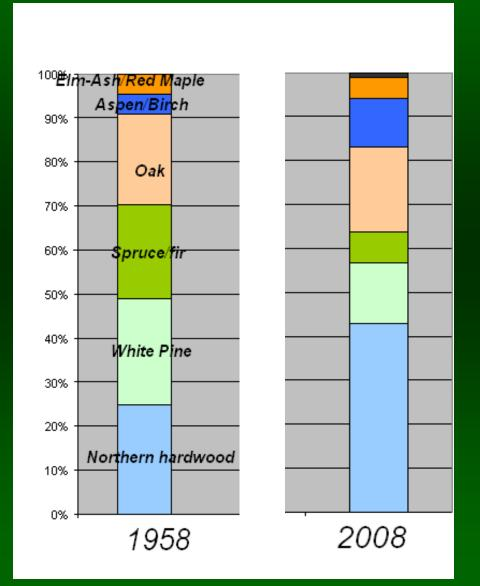




Ecological Systems (New National Classification & Map)

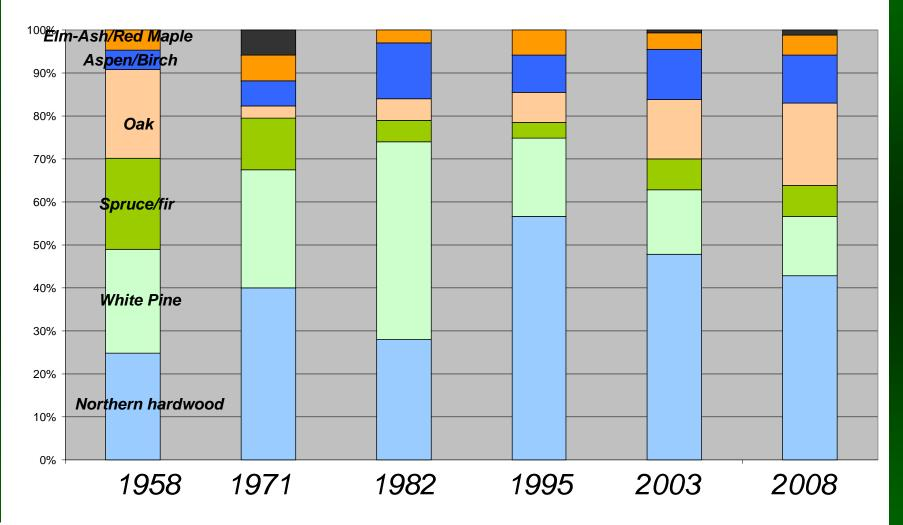


Forest Type Changes Over Time





Kennebec County Forest Types

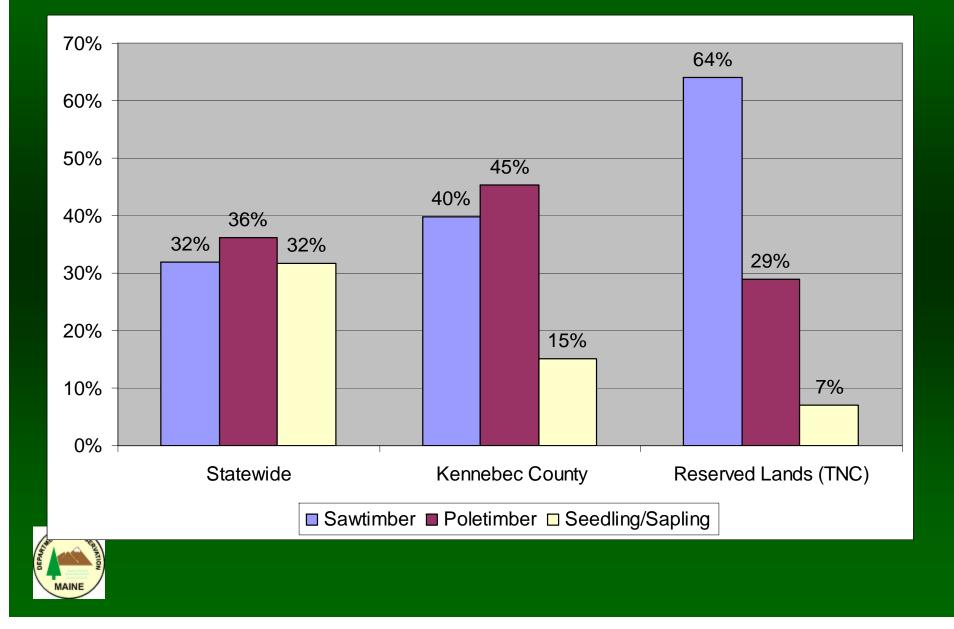




Growing Stock in Kennebec County



Forest Condition: Stand Size Class



Early successional forests are being lost in Southern Maine



But we know how to create them...







Old forests are also uncommon and declining across the region

<u>Estimates of 'old growth' (NCSSF)</u> Maine – 0.17% New Hampshire – 0.41% Vermont – 0.05% New York – 0.70% Pennsylvania – 0.06% Connecticut – 0.01%



Some species associated with old forest may be at risk







Are we favoring habitat generalists at the expense of specialists?



Take Home Messages

 More than 2/3 of Kennebec County is forested, and volume has nearly doubled over the past 50 years

 Both early and late-successional forests are at risk, with potential impacts on biodiversity and habitat values

• Other challenges to our forests include increasing fragmentation, invasive species, and climate change