Relevant Landmarks for Maine Building Exhibitors

See next pages for more maps, booth diagrams, and Building images

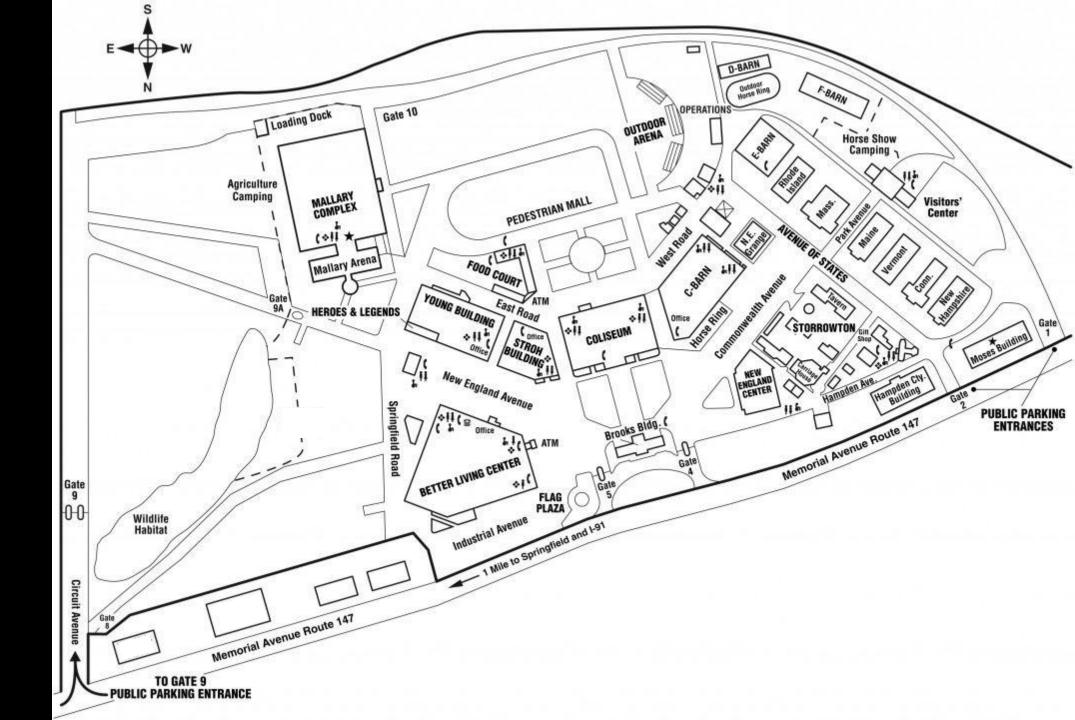
- A. <u>Gate 1</u> primary entrance for State Buildings
- B. Parking limited availability; Gate 9 is overflow
- C. State Building Storage lot Pay fee to Fair
- D. Transportation hub admission gate and scanner
- E. Maine Building
- F. ME Building front entry/exits; lawn (Maine Day setup)
- G. ME Building rear entry/exits vehicle load-in option
- H. Footpath between VT and ME Buildings
- I. Roadway between ME and MA Building
- J. Potato Line (outside the Maine Building)
- K. Road behind State Buildings off-hours vehicle access, parade line up
- L. Gate 1 gate captain HQ and off-hours vehicle entrance
- M. Avenue of States In front of State Buildings
- N. Coliseum Location to remit voucher and get a photo ID badge
- O. Fairgrounds Operations HQ Visit for golf cart maintenance, requesting grease barrels, etc.
- P. Public Restrooms and clock tower



Satellite View of ESE grounds



ESE Facility Map



©2021 Microsoft Corporation | 10/26/2013 1305 MEMORIAL, West Springfield, MA 01089, United States

Avenue of the States

.

Ε

F


Avenue of the States

orn with this imaga

- FREAM





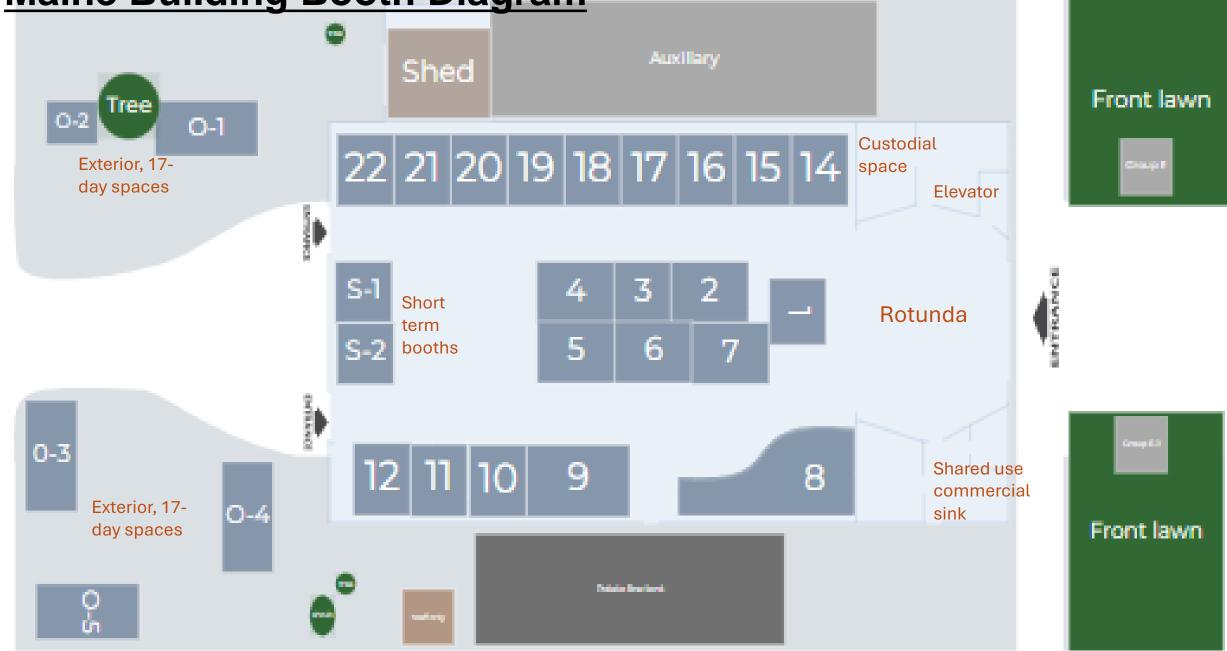








Maine Building Booth Diagram



Maine Building First Floor Interior view, rotunda Maine Building First Floor Interior view, backdrop for spaces 2 through 7

Maine Building First Floor Interior view, example of backdrop for spaces 14 through 22

0 00 00

Maine Building First Floor Interior view, example of backdrop for spaces 9 through 12

