

Jami MacNeil
Environmental Specialist III
Bureau of Land Resources
Maine Department of Environmental Protection
28 Tyson Drive
Augusta, ME 04330
By email: Jami.Macneil@Maine.gov

October 5, 2019

Re: NRPA application for a boat ramp and pier, 126 Golden Ridge Road, Alna, ME 04535

Dear Ms. MacNeil,

I am writing to oppose the current application by Jeff Spinney for a Natural Resources Protection Act permit for a boat ramp and pier on the Sheepscot River on tax map R-4, parcel 21A for the following reasons.

Inconsistent with Maine's Outstanding River Designation

The Sheepscot River is a Maine treasure of national significance. The area of the proposed development has been designated as Class AA by the state of Maine. The statute states ¹; "Class AA shall be the highest classification and shall be applied to waters which are outstanding natural resources and which should be preserved because of their ecological, social, scenic or recreational importance." The Sheepscot River's reversing falls is a natural barrier to most motorized boats and is a destination for thrill-seeking kayaker's looking to practice their white-water skills. This natural feature along with the fact that all formal and informal access points upstream of the falls on the river are limited to hand-carry boats has defined the social, scenic and recreational attributes of the river by creating an experience of quiet solitude for anglers, paddlers, duck hunters and others recreating on the river. Creating motorized boat access for shared use (25 or more undefined users) at this site would significantly diminish these values and should not be allowed. This permit for shared use is a forever decision. The current owner would manage the access responsibly, but there is no guarantee that future owners would.

To be clear, Midcoast Conservancy supports public access to the river consistent with current uses. Indeed, two of Midcoast Conservancy's preserves provide hand-carry access for boats (e.g. Drucker and Bass Falls) and we have partnered with others to improve public access for hand-carry boats at Head Tide dam in Alna and Coopers Mills in Whitefield. We seek to be part of offering additional opportunities for appropriate public access to the Sheepscot River for residents all along the river.

Risk of Introducing Invasive Aquatic Plants

The state of Maine has recognized that motorized boats along with the trailers they come on carry a significant risk over non-motorized boats for transferring invasive aquatic plants to our pristine lakes and rivers (see attachment A). Since 2008, Maine has been a leader in preventing the spread of invasive plants

¹ 38 M.R.S.A Sections 484 and 485





by requiring all motorized boat owners purchase and display Preserve Maine Waters sticker² on their boats. Still, the risk is very real (see attachment B). This proposal for a shared-use boat launch for 25 motorized boats will put an undue risk of transferring invasive plants to the river with no opportunity for the type of boat inspections and education that typically exists at public sites.

At risk of is the degradation by invasive plants on rare plant communities. Within this stretch of the Sheepscot River are 8 rare plants (listed as special concern) and two rare natural communities (see attachments C and D).

Protecting Public and Private Investment

Substantial resources have been dedicated towards the protection and restoration of the Sheepscot River by multiple Federal, State, municipal and private entities including the U.S. Fish and Wildlife Service, NOAA, Maine Dept. of Marine Resources, Maine Outdoor Heritage Fund, Atlantic Salmon Federation, Midcoast Conservancy, multiple municipalities including the towns of Alna and Whitefield, and numerous private organizations. Midcoast Conservancy alone has protected over 6,000 acres of land within the Sheepscot watershed including several miles of frontage between Head Tide Village and Reversing Falls. These undeveloped lands along with other protected lands (see attachment E) are a crucial part of maintaining the river's AA water quality designation and will forever act to filter contaminants, limit erosion, control flooding and provide shade and cooling of the river for cold water fisheries including the endangered Atlantic salmon and all 12 species of migratory fish.

Inconsistent with Alna Shoreland Zoning Ordinance

Given the project is wholly within the Resource Protection District in Alna, we have identified several potential inconsistencies of this project with the municipal ordinance³ that need to be addressed including: whether this project should be considered a commercial use (Land Use table 1, 15-C) given the financial obligation for members to pool their dues to maintain this development (see application attachment 1, paragraph 6); whether or not the use constitutes a "marina" (Land Use table 1, Section 29) as defined in the ordinance and whether or not any portion of the pier, dock, wharf or other structure is a "permanent structure" (Land Use table 1, section 17 b).

We urge the Maine Dept. of Environmental Protection to be part of protecting the tremendous investment, worth millions of dollars that has been spent towards restoring and protecting the Sheepscot River and deny this permit as currently proposed. A boat ramp for personal use only with a smaller, more appropriately sized float system is better suited for this location.

~:			1	
V 1	nc	are	ΛIτ	7
ı 7 ا	110		7 I V	ν.

Jody Jones Executive Director



² https://www.maine.gov/dep/water/invasives/invsticker.html

³ https://www.alna.maine.gov/ordinances-permits-and-fees-1

Do your part: Protect Maine waters from invasive plants and animals.

CLEAN plant debris, mud and algae from all boating and fishing gear and dispose in trash.

DRAIN live well, bilge water, and engine water away from waterbody.

DRY any gear that comes into contact with water.




Avoid fines by making sure that you are not transporting aquatic plants.

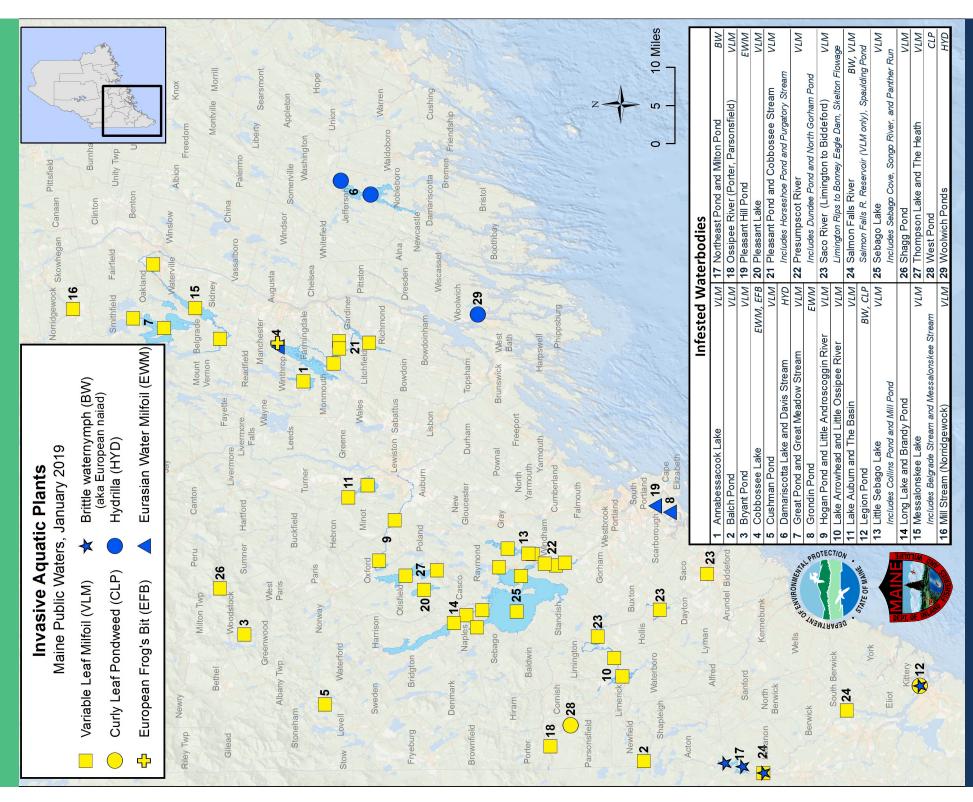
Up to **\$2,500** for transporting **any** aquatic plant

Up to **\$500** for failing to affix the invasive species sticker to your motorized craft (including seaplanes)

To report a violation







Find out more: www.maine.gov/dep/water/invasives

Maine Lakes with known Invasive Aquatic Species				
MIDAS	LAKENAME	Species		
9961	Annabessacook Lake	Variable-leaf milfoil		
3748	Auburn Lake	Variable-leaf milfoil		
3898	Balch & Stump Ponds	Variable-leaf milfoil		
9685	Bay of Naples Lake	Variable-leaf milfoil		
3464	Bryant Pond	Variable-leaf milfoil		
5236	Cobbosee lake	Eurasian watermilfoil, Frogs Bit		
3728	Collins Pond	Variable-leaf milfoil		
3224	Cushman Pond	Variable-leaf milfoil		
5400	Damariscotta Lake	Hydrilla		
3732	Dundee Pond	Variable-leaf milfoil		
3922	Great East Lake	Variable-leaf milfoil (eradicated)		
5274	Great Pond	Variable-leaf milfoil		
	Grondin Pond	Eurasian water-milfoil		
3770	Hogan Pond	Variable-leaf milfoil		
9715	Lake Arrowhead	Variable-leaf milfoil		
3714	Little Sebago Lake	Variable-leaf milfoil		
5280	Messalonskee Lake	Variable-leaf milfoil		
3762	Middle Range Pond	Variable-leaf milfoil (eradicated)		
3726	Mill Pond	Variable-leaf milfoil		
155	Milton Pond	European naiad		
3876	Northeast Pond	European naiad		
3388	Parker Pond	Variable-leaf milfoil (eradicated)		
3940	Pickerel Pond	Hydrilla		
6436	Pleasant Hill Pond	Eurasian water milfoil		
3446	Pleasant Lake	Variable-leaf milfoil		
5254	Pleasant Pond	Variable-leaf milfoil		
5352	Salmon Pond	Eurasian water milfoil (eradicated)		
5786	Sebago Cove	Variable-leaf milfoil		
5786	Sebago Lake	Variable-leaf milfoil		
5786	Sebago Lake Basin	Variable-leaf milfoil		
3470	Shagg Pond	Variable-leaf milfoil		
3872	Spaulding Pond	Variable-leaf milfoil, European naiad		

Variable-leaf milfoil

Variable-leaf milfoil

Variable-leaf milfoil

Curly-leaf pondweed

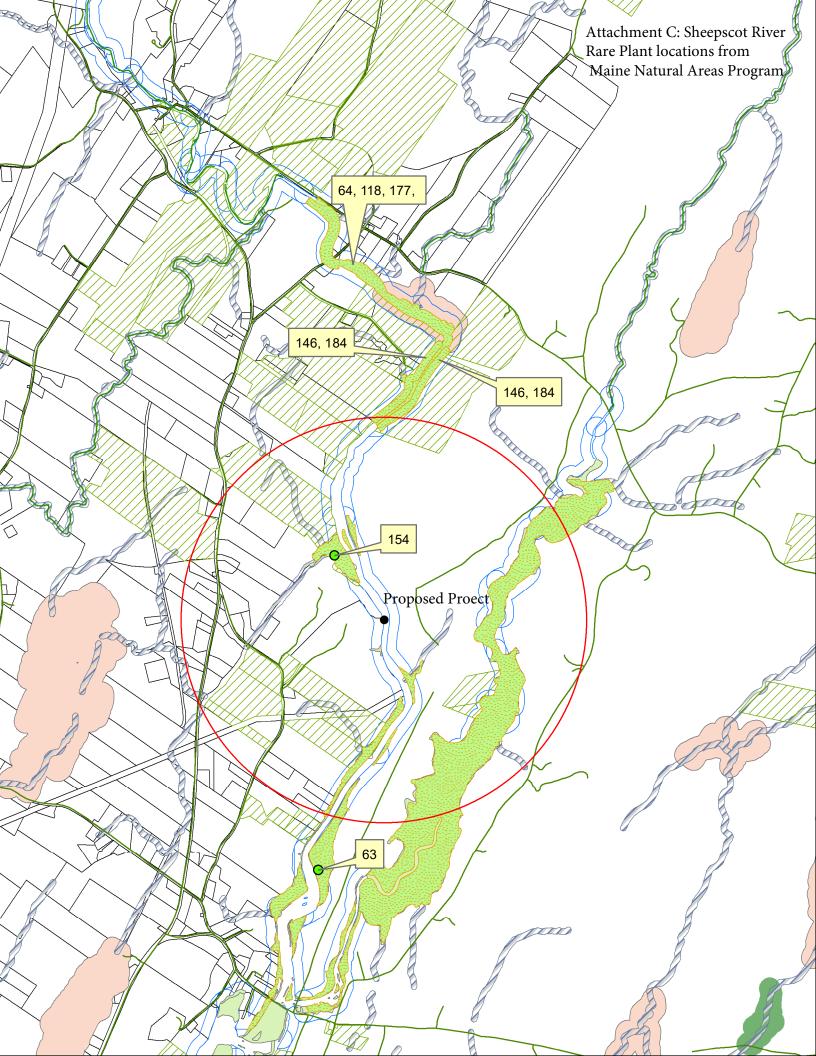
71 The Basin

3444 Thompson Lake

5254 Upper Pleasant Pond Variable-leaf milfoil

3444 The Heath

3186 West Pond



Attachment D: Rare Plants of the Lower Sheepscot River

Source: Maine Natural Areas Program

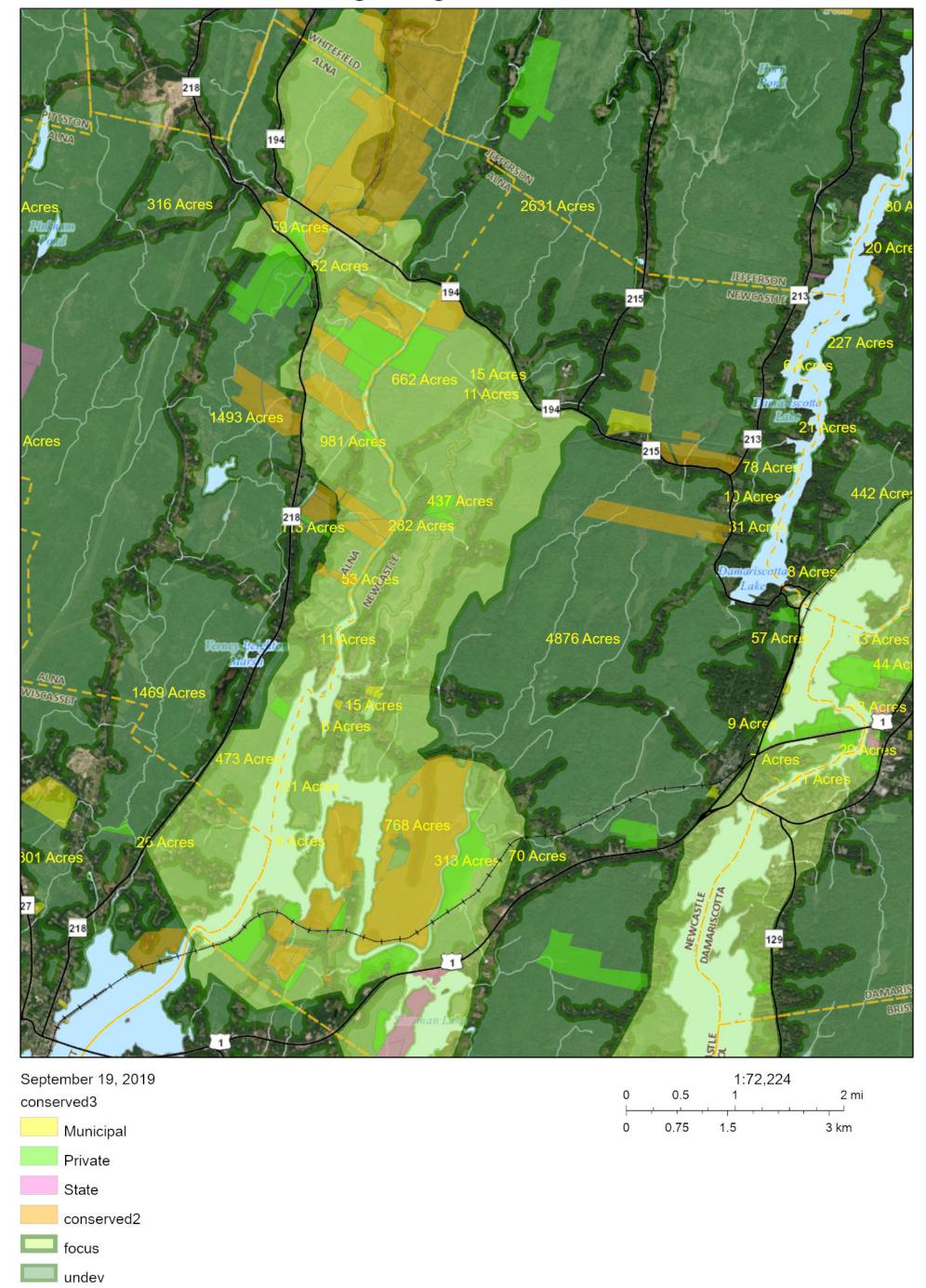
				G	S				
OBJECTID	SNAME	SCOMNAME	LAST_OBS_D	RANK	RANK	SPROT	EORANK	FIRST_OBS	SURVEY_DAT
		Saltmarsh False-				Species of Special			
63	Agalinis maritima	foxglove	1990-08-21	G5	S3	Concern	H - Historical	1966-08-15	1990-08-21
	Sagittaria								
	montevidensis ssp.	Spongy-leaved				Species of Special	B - Good estimated		
64	spongiosa	Arrowhead	2012-08-14	G5T4	S3	Concern	viability	1984	2012-08-14
		Estuary Bur-				Species of Special	B - Good estimated		
118	Bidens hyperborea	marigold	2012-08-14	G4	S3	Concern	viability	1983	2012-08-14
						Species of Special	C - Fair estimated		
146	Limosella australis	Mudwort	1998-08-31	G4G5	S3	Concern	viability	1959-08-14	1998-08-31
						Species of Special	B - Good estimated		
154	Zannichellia palustris	Horned Pondweed	1998-08-31	G5	S2	Concern	viability	1998-08-31	1998-08-31
		Saltmarsh False-				Species of Special	A - Excellent estimated		
169	Agalinis maritima	foxglove	2011-06-21	G5	S3	Concern	viability	1990-07-27	2011-06-21
						Species of Special	A - Excellent estimated		
177	Eriocaulon parkeri	Parker's Pipewort	2009-08-27	G3	S3	Concern	viability	1922	2009-08-27
						Species of Special			
184	Crassula aquatica	Pygmyweed	1985-09-08	G5	S2S3	Concern	H - Historical	1985-09-08	2009-08-27
		Brackish Tidal					B - Good estimated		
294	Brackish tidal marsh	Marsh	2011-06-21	GNR	S3	Natural Community	viability	1999-08-20	2011-06-21
	Mixed graminoid -						BC - Good or fair		
296	forb saltmarsh	Mixed Saltmarsh	2011-09-27	G5	S3	Natural Community	estimated viability	2011-09-27	2011-09-27

Attachment D: Rare Plants of the Lower Sheepscot River

Source: Maine Natural Areas Program

OBJECTID	HABITAT	ACRES	
	Tidal wetland (non-		
63	forested, wetland)	0.12052810000	
	Tidal wetland (non-		
64	forested, wetland)	67.96869276000	
	Tidal wetland (non-		
118	forested, wetland)	54.39652068000	
	Tidal wetland (non-		
146	forested, wetland)	33.84567269000	
	Tidal wetland (non-		
154	forested, wetland)	0.12052810000	
	Tidal wetland (non-		
169	forested, wetland)	24.67834444000	
	Tidal wetland (non-		
177	forested, wetland)	55.82328734000	
	Open water (non-forested,		
184	wetland)	23.91716364000	
	Tidal wetland (non-		
294	forested, wetland)	547.57594635000	
	Tidal wetland (non-		
296	forested, wetland)	366.85912994000	

Beginning With Habitat



BwH Source: Esri, DigitalGlobe, GeoEye, Earthstar Geographics, CNES/ Airbus DS, USDA, USGS, AeroGRID, IGN, and the GIS User Community